

Boundary Commission for Northern Ireland

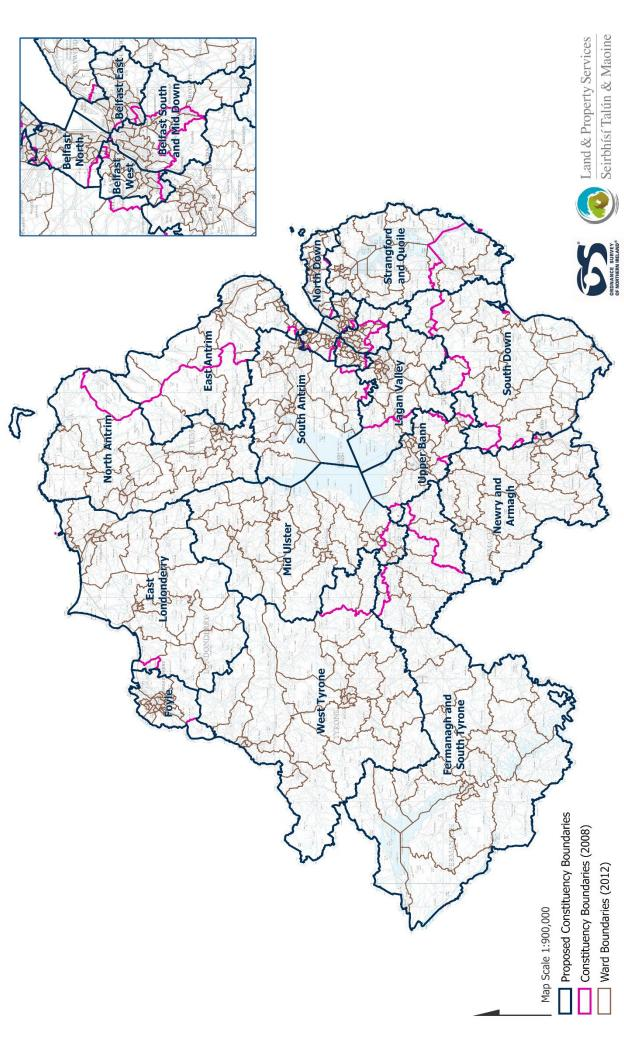


Maps to accompany Initial Proposals for the

2023 Parliamentary Constituency Boundary Review

October 2021

Initial Proposals and Existing Constituency Boundaries



Maps used in Commission documents and on our website are based upon Crown Copyright material and are reproduced with the permission of Land & Property Services under delegated authority from the Keeper of Public Records, Crown copyright and database right (2021).

These maps may be reproduced for purposes of communicating with the Commission regarding the review of constituency boundaries.

Initial Proposals: Belfast East



Map Scale 1:70,000

Proposed Constituency Boundaries

Ward Boundaries (2012)





Maps used in Commission documents and on our website are based upon Crown Copyright material and are reproduced with the permission of Land & Property Services under delegated authority from the Keeper of Public Records, Crown copyright and database right (2021).

These maps may be reproduced for purposes of communicating with the Commission regarding the review of constituency boundaries.

Initial Proposals: Belfast North



Map Scale 1:65,000 **Proposed Constituency Boundaries** Ward Boundaries (2012)





Maps used in Commission documents and on our website are based upon Crown Copyright material and are reproduced with the permission of Land & Property Services under delegated authority from the Keeper of Public Records, Crown copyright and database right (2021).

Initial Proposals: Belfast South and Mid Down



Maps used in Commission documents and on our website are based upon Crown Copyright material and are reproduced with the permission of Land & Property Services under delegated authority from the Keeper of Public Records, Crown copyright and database right (2021).

Initial Proposals: Belfast West



Map Scale 1:60,000

Proposed Constituency Boundaries

Ward Boundaries (2012)





Maps used in Commission documents and on our website are based upon Crown Copyright material and are reproduced with the permission of Land & Property Services under delegated authority from the Keeper of Public Records, Crown copyright and database right (2021).

These maps may be reproduced for purposes of communicating with the Commission regarding the review of constituency boundaries.

Initial Proposals: East Antrim



Maps used in Commission documents and on our website are based upon Crown Copyright material and are reproduced with the permission of Land & Property Services under delegated authority from the Keeper of Public Records, Crown copyright and database right (2021).

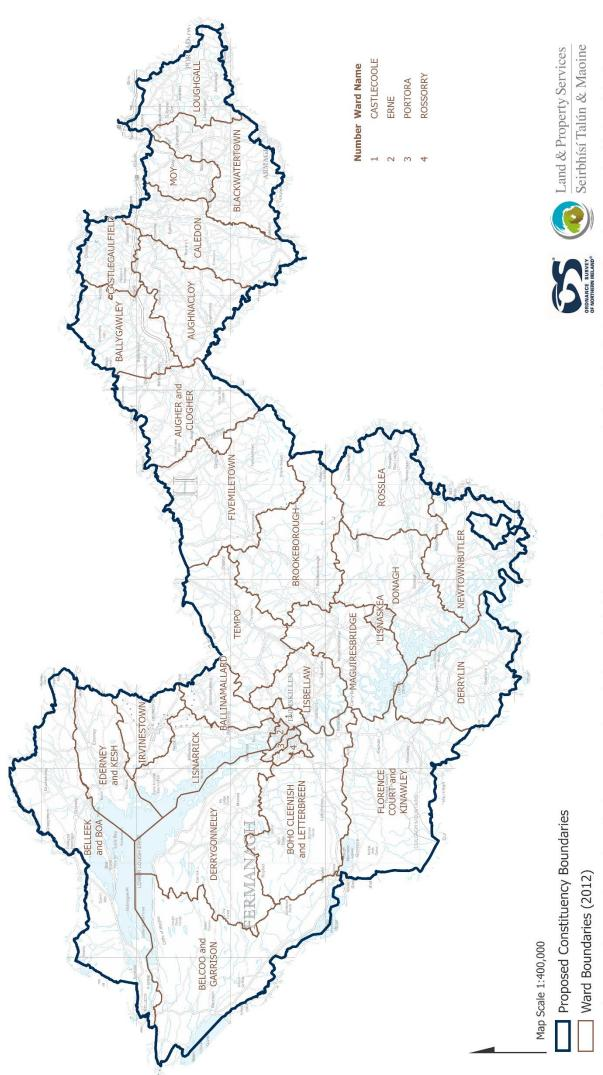
These maps may be reproduced for purposes of communicating with the Commission regarding the review of constituency boundaries.

Initial Proposals: East Londonderry



Maps used in Commission documents and on our website are based upon Crown Copyright material and are reproduced with the permission of Land & Property Services under delegated authority from the Keeper of Public Records, Crown copyright and database right (2021).

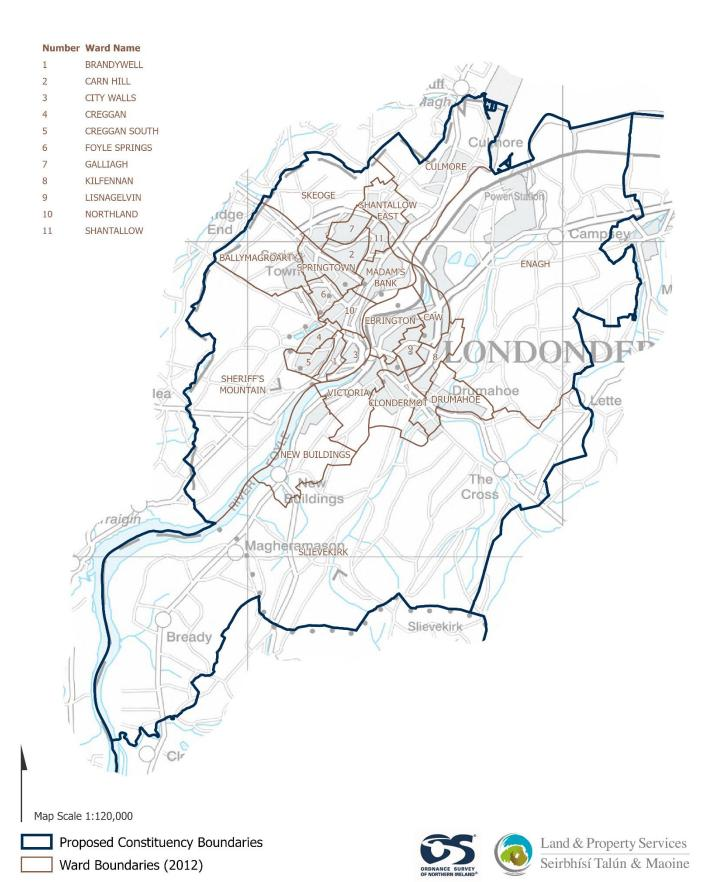
Initial Proposals: Fermanagh and South Tyrone



Maps used in Commission documents and on our website are based upon Crown Copyright material and are reproduced with the permission of Land & Property Services under delegated authority from the Keeper of Public Records, Crown copyright and database right (2021).

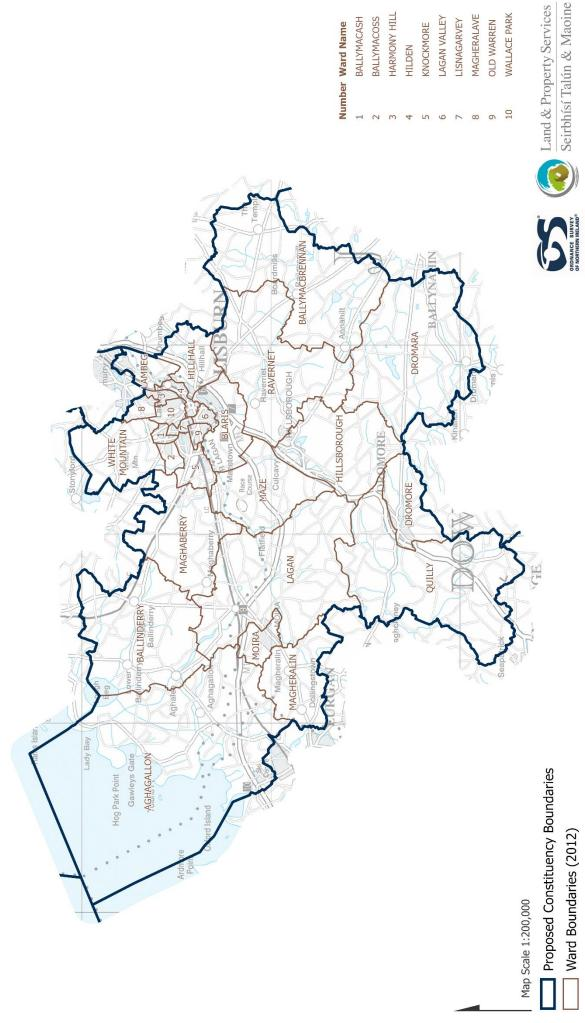
These maps may be reproduced for purposes of communicating with the Commission regarding the review of constituency boundaries.

Initial Proposals: Foyle



Maps used in Commission documents and on our website are based upon Crown Copyright material and are reproduced with the permission of Land & Property Services under delegated authority from the Keeper of Public Records, Crown copyright and database right (2021).

Initial Proposals: Lagan Valley



Maps used in Commission documents and on our website are based upon Crown Copyright material and are reproduced with the permission of Land & Property Services under delegated authority from the Keeper of Public Records, Crown copyright and database right (2021).

These maps may be reproduced for purposes of communicating with the Commission regarding the review of constituency boundaries.

MAGHERALAVE

LAGAN VALLEY LISNAGARVEY

KNOCKMORE

HILDEN

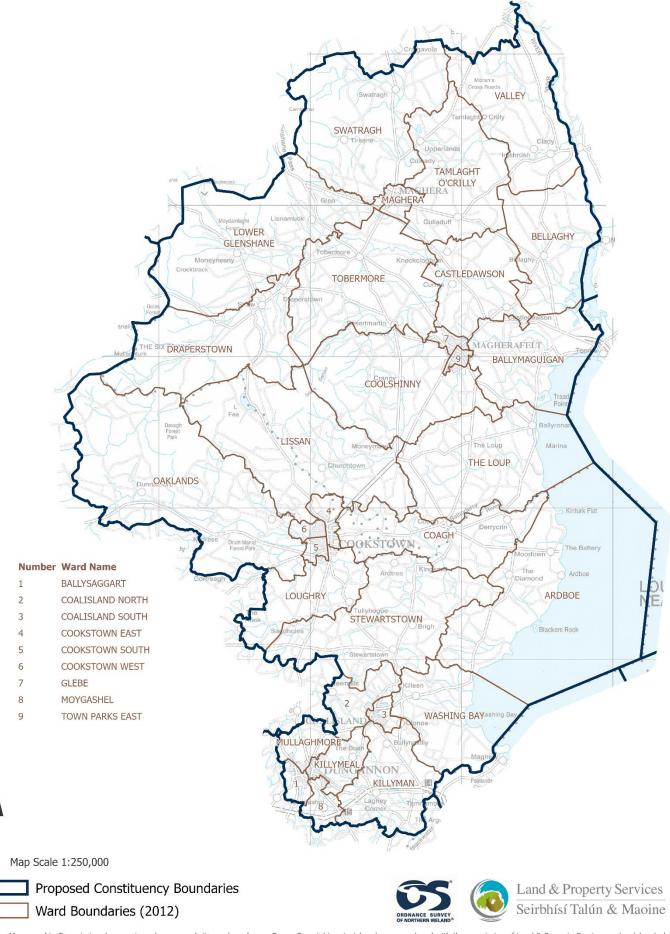
WALLACE PARK

OLD WARREN

HARMONY HILL BALLYMACOSS

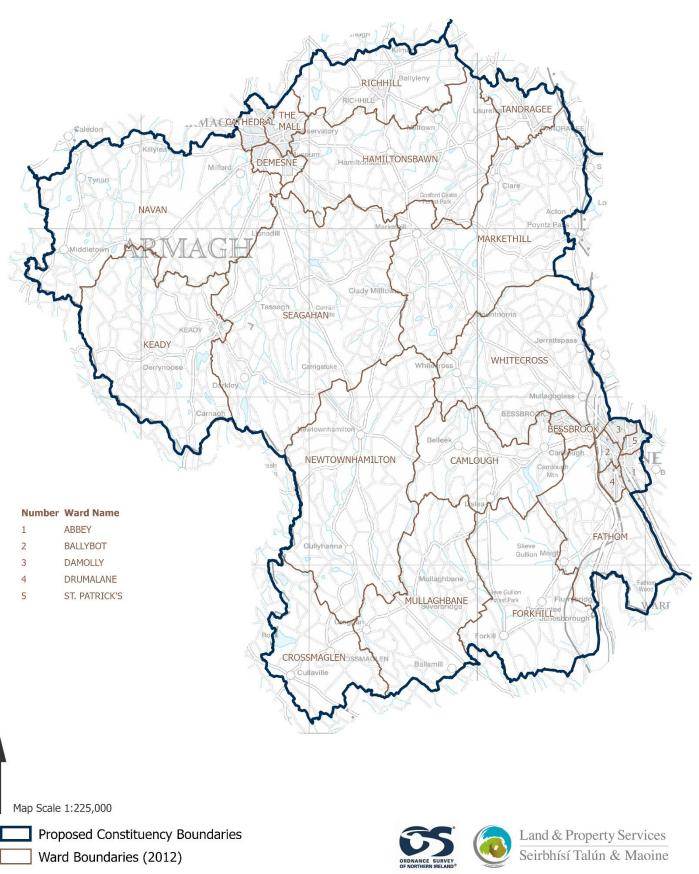
BALLYMACASH

Initial Proposals: Mid Ulster



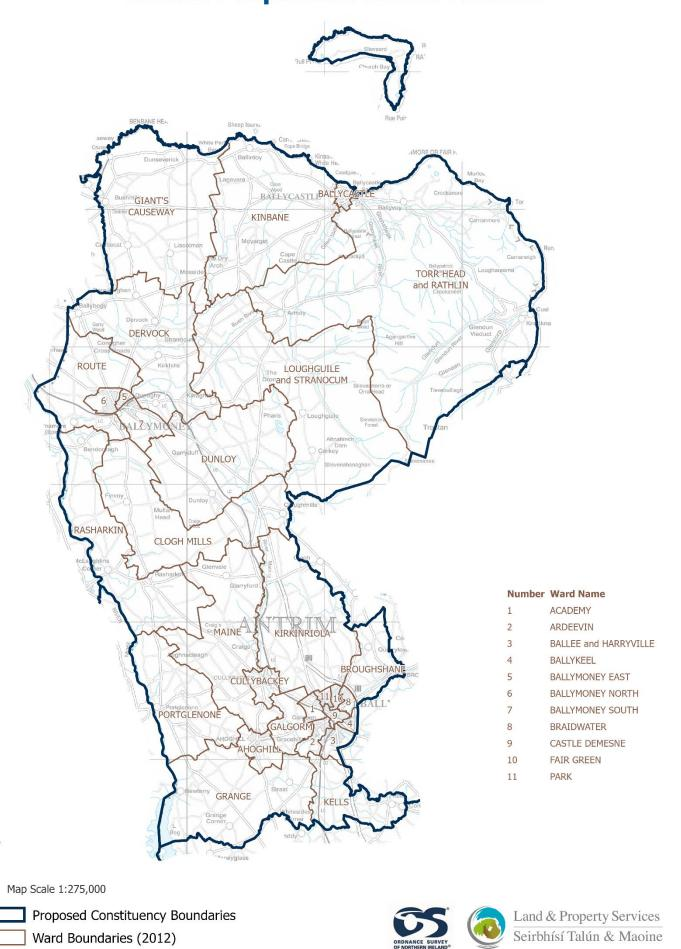
Maps used in Commission documents and on our website are based upon Crown Copyright material and are reproduced with the permission of Land & Property Services under delegated authority from the Keeper of Public Records, Crown copyright and database right (2021).

Initial Proposals: Newry and Armagh



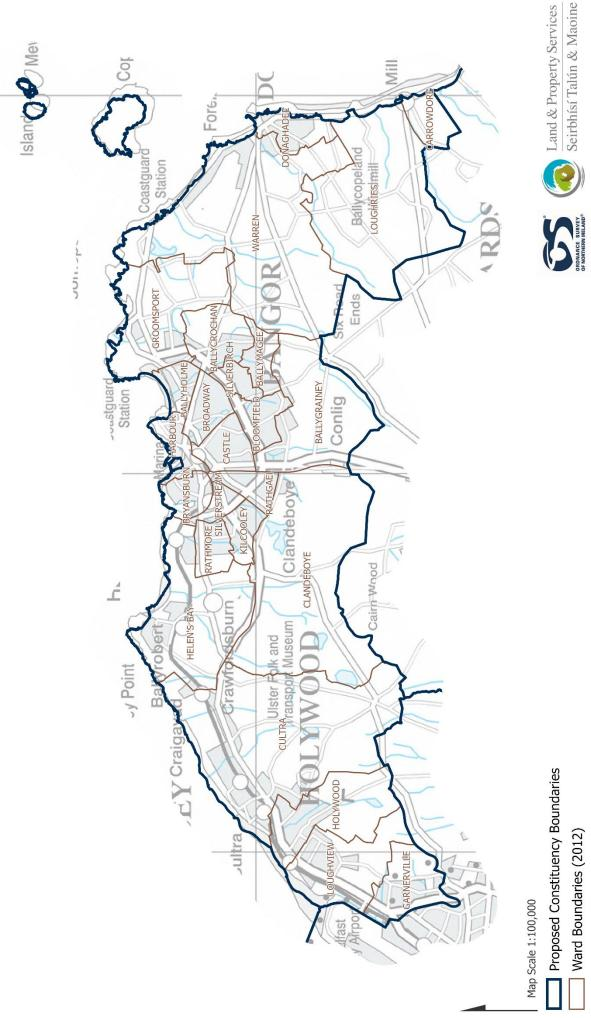
Maps used in Commission documents and on our website are based upon Crown Copyright material and are reproduced with the permission of Land & Property Services under delegated authority from the Keeper of Public Records, Crown copyright and database right (2021).

Initial Proposals: North Antrim



Maps used in Commission documents and on our website are based upon Crown Copyright material and are reproduced with the permission of Land & Property Services under delegated authority from the Keeper of Public Records, Crown copyright and database right (2021).

Initial Proposals: North Down



Maps used in Commission documents and on our website are based upon Crown Copyright material and are reproduced with the permission of Land & Property Services under delegated authority from the Keeper of Public Records, Crown copyright and database right (2021).

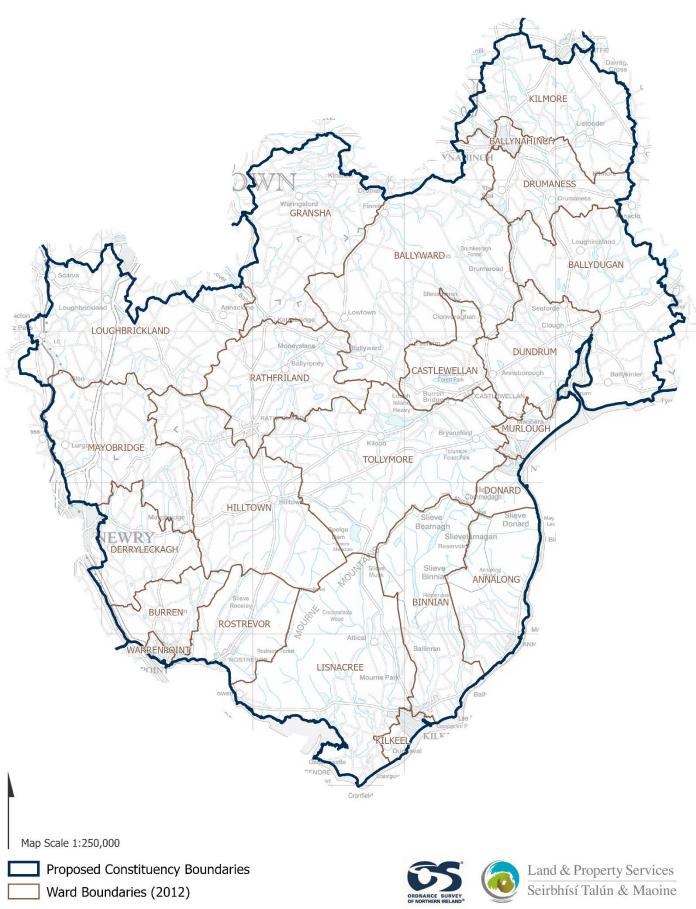
These maps may be reproduced for purposes of communicating with the Commission regarding the review of constituency boundaries.

Initial Proposals: South Antrim



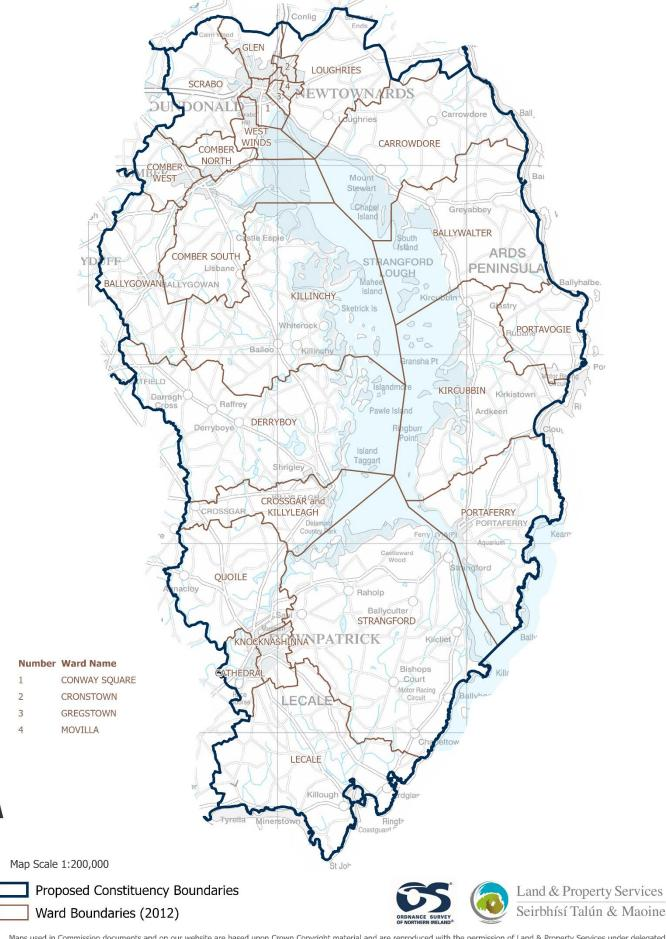
Maps used in Commission documents and on our website are based upon Crown Copyright material and are reproduced with the permission of Land & Property Services under delegated authority from the Keeper of Public Records, Crown copyright and database right (2021).

Initial Proposals: South Down



Maps used in Commission documents and on our website are based upon Crown Copyright material and are reproduced with the permission of Land & Property Services under delegated authority from the Keeper of Public Records, Crown copyright and database right (2021).

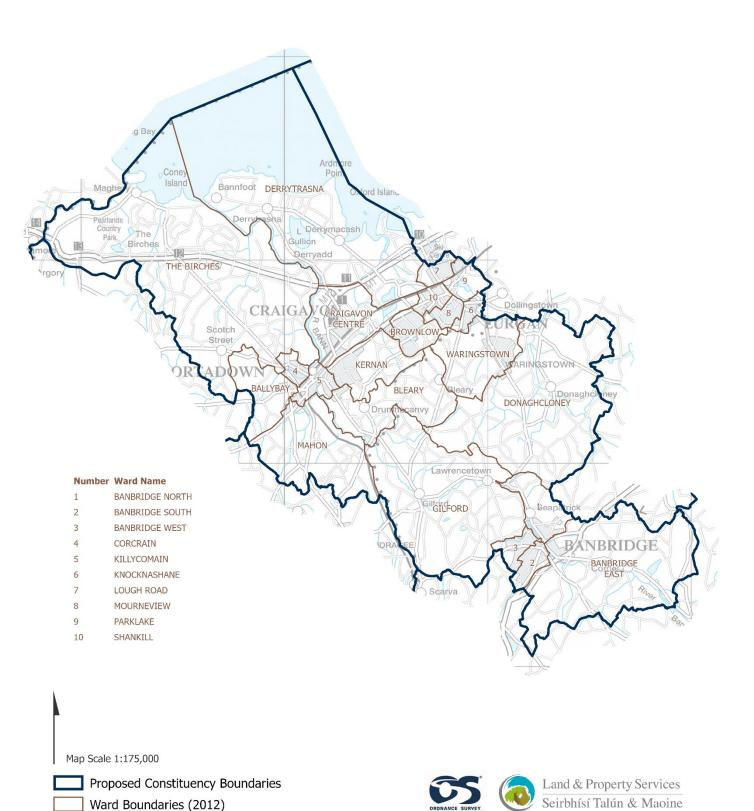
Initial Proposals: Strangford and Quoile



Maps used in Commission documents and on our website are based upon Crown Copyright material and are reproduced with the permission of Land & Property Services under delegated authority from the Keeper of Public Records, Crown copyright and database right (2021).

These maps may be reproduced for purposes of communicating with the Commission regarding the review of constituency boundaries.

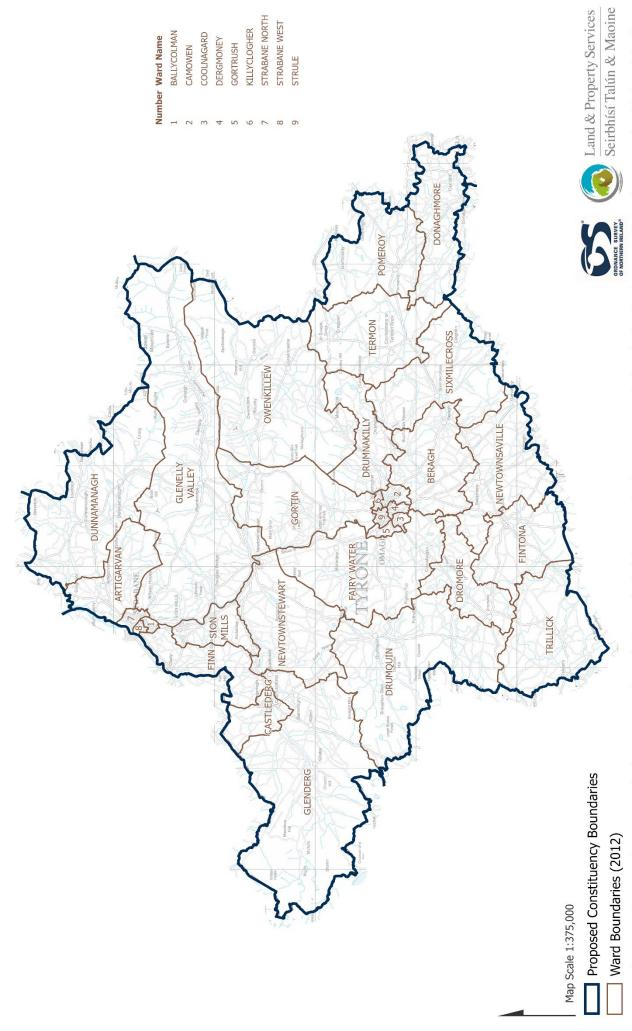
Initial Proposals: Upper Bann



Maps used in Commission documents and on our website are based upon Crown Copyright material and are reproduced with the permission of Land & Property Services under delegated authority from the Keeper of Public Records, Crown copyright and database right (2021).

These maps may be reproduced for purposes of communicating with the Commission regarding the review of constituency boundaries.

Initial Proposals: West Tyrone



Maps used in Commission documents and on our website are based upon Crown Copyright material and are reproduced with the permission of Land & Property Services under delegated authority from the Keeper of Public Records, Crown copyright and database right (2021).

These maps may be reproduced for purposes of communicating with the Commission regarding the review of constituency boundaries.